

Walsall Site Allocation Document

Publication Draft Plan: Ward Map Book



Planning 2026: Have Your Say

Publication Consultation

Consultation Period: 7th March – 3rd May 2016



Walsall Council



Ward Map Book

The maps in this document are to be used in conjunction with the Publication Draft Plan and Draft Policies Map as part of the Publication Stage Consultation on Walsall's Site Allocation Document (SAD).

All maps featured in this book use Ordnance Survey Base maps under the following Licensing Agreement:

Reproduced from the Ordnance Survey mapping with the permission of the Controller of Her Majesty's Stationery Office.

© Crown copyright. Unauthorised reproduction infringes Crown copyright and may lead to prosecution or civil proceedings.

© Crown copyright and database rights 2016 Ordnance Survey 100019529

Key to all maps

Map Number	Ward Maps
1	Aldridge Central and South
2	Aldridge North and Walsall Wood
3	Bentley and Darlaston North
4	Birchills Leamore
5	Blakenall
6	Bloxwich East
7	Bloxwich West
8	Brownhills
9	Darlaston South
10	Paddock
11	Palfrey
12	Pelsall
13	Pheasey Park Farm
14	Pleck
15	Rushall - Shelfield
16	Short Heath
17	St. Matthews
18	Streetly
19	Willenhall North
20	Willenhall South

KEY

- Town and District Centres
- Borough Boundary

BCCS Regeneration Corridors

- 5 Loxdale - Moxley
- 6 Wednesfield - Willenhall - Darlaston
- 7 Bloxwich - Birchills - Bescot
- 8 Hill Top
- 15 Brownhills

Homes for Our Communities

(a) General Housing

- Land Allocated for New Housing Development - HC1

(b) Accommodation for Gypsies, Travellers and Travelling Showpeople

- Existing Traveller Sites to be Safeguarded - HC4
- Existing Showpeople Sites to be Safeguarded - HC4
- Existing Temporary or Personal Traveller Sites to be Made Permanent - HC4
- New Showpeople Sites - HC4
- New Traveller Sites and Existing Sites to be Expanded - HC4
- New Traveller or Showpeople Sites - HC4

Site Extents

- Existing Traveller Sites or New Traveller or Showpeople Sites
- New Traveller Sites and Existing Sites to be Expanded
- Existing Temporary or Personal Traveller Sites to be Made Permanent
- TSE

Providing for Industrial Jobs and Prosperity

- Existing High Quality Industry - IND1
- Potential High Quality Industry - IND2
- Retained Local Quality Industry - IND3
- Local Industry Consider for Release - IND4
- New Employment Opportunities - IND5
- Employment Sites Vacant at January 2016

Strengthening Our Local Centres

- Local Centres - SLC1
- Local Centres Development Opportunities - SLC2

Open Space, Leisure and Community Facilities

- Open Space - OS1
- University of Wolverhampton Campus - UW1
- Cemetery Extension - UDP Saved Policy LC11
- Greenways (Complete, Protected) - UDP Saved Policy LC5
- Greenways (Proposed) - UDP Saved Policy LC5

Environmental Network

- Green Belt - GB1

- Site of Special Scientific Interest (SSSI) - EN1
- Local Nature Reserves (LNR) - EN1
- Site of Importance for Nature Conservation (SINC) - EN1
- Site of Local Importance for Nature Conservation (SLINC) - Linear - EN1
- Site of Local Importance for Nature Conservation (SLINC) - EN1
- Ancient Woodland - EN2

Water Environment

- Flood Zone 2 - EN3
- Flood Zone 3 - EN3
- Source Protection Zones - UDP Saved Policy ENV40
- Canals - EN4
- Indicative Route of Hatherton Branch Canal Restoration - EN4

Historic Environment

- Conservation Area - EN5
- Listed Buildings
- Locally Listed Buildings
- Scheduled Monuments
- Registered Parks and Gardens
- Great Barr Hall and Estate and St Margaret's Hospital - EN7
- Highgate Brewery - EN6

Sustainable Waste Management

- Strategic Waste Sites - W1, W2
- Other Existing Waste Sites - W1, W2
- Potential Waste Sites - W1, W3, W4

Sustainable Use of Minerals

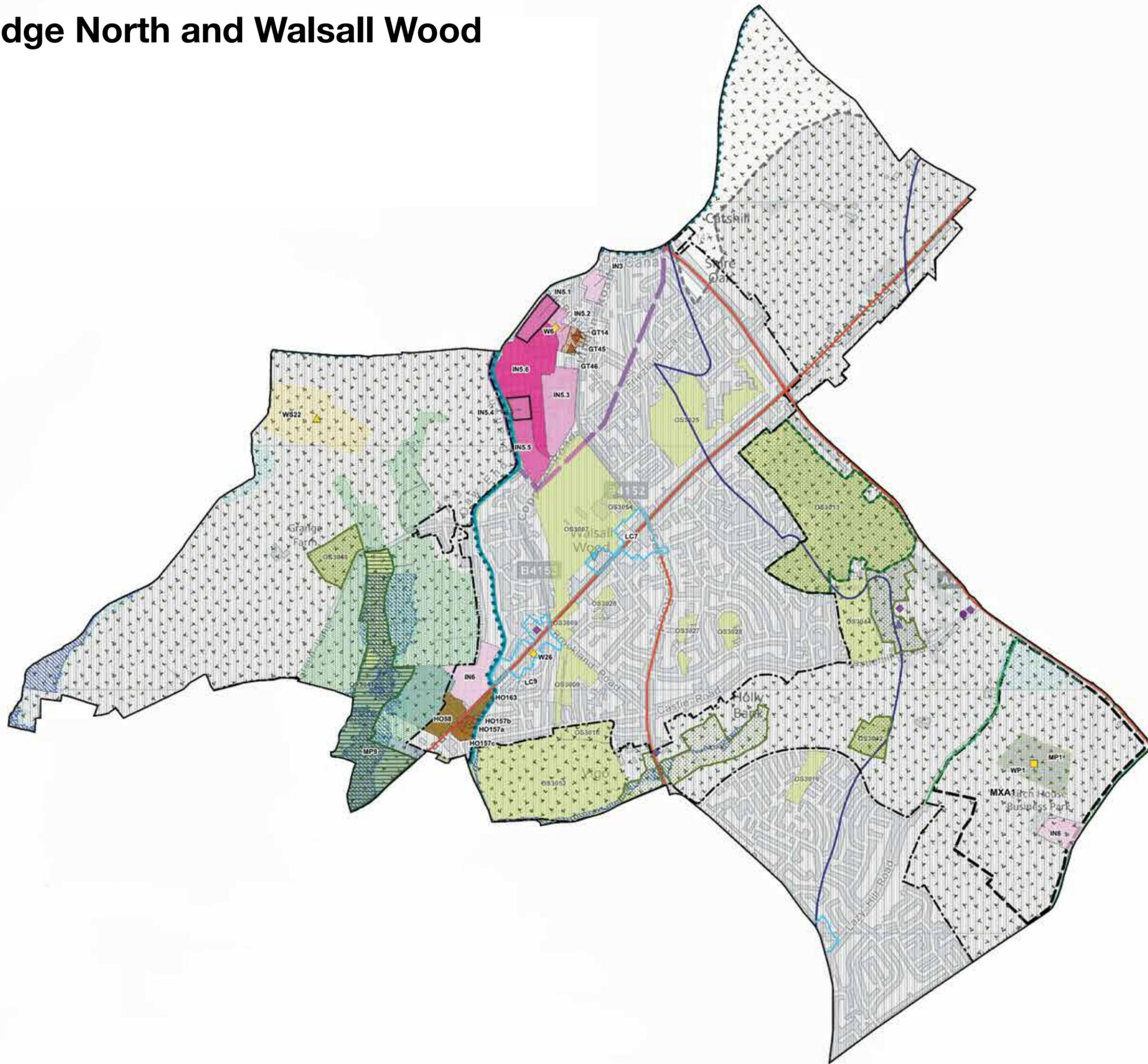
- Minerals Safeguarding Area - M1
- Mineral Infrastructure Sites - M2, M3
- Brick Works - M6
- Permitted Minerals Sites - M4, M5, M7, M8, M9
- Minerals Areas of Search - M4, M5, M7
- Potential New Minerals Sites - M7

Strategic Transport Network

- Strategic Highways Network: Motorways - UDP Saved Policies T4(a), T5
- A5 - UDP Saved Policies T4(a), T5
- Key Road Network (Draft) - UDP Saved Policies T4(a), T5
- Strategic Rail Network - UDP Saved Policy T3
- Bradley Lane Metro Park and Ride - UDP Saved Policy T3



Aldridge North and Walsall Wood



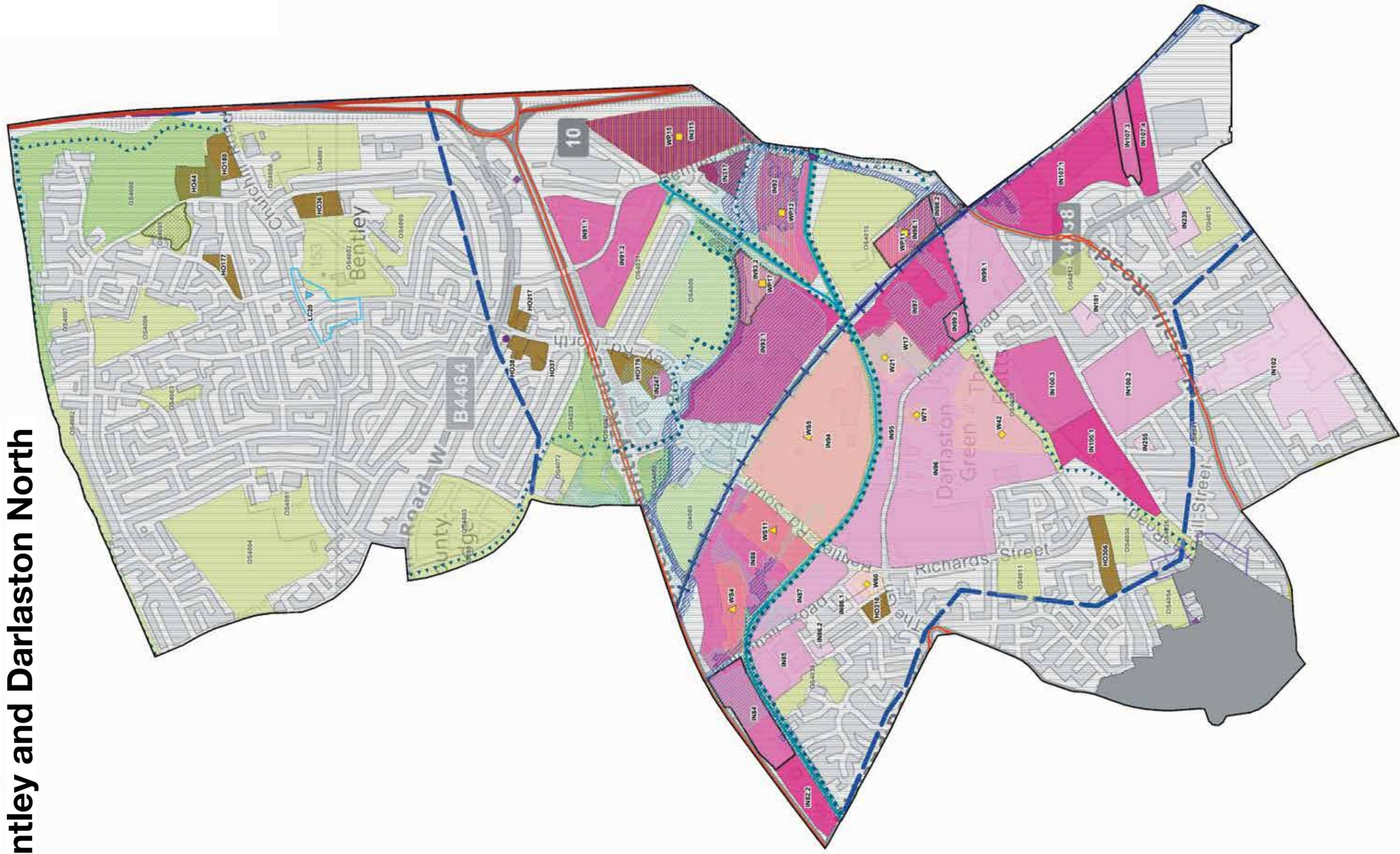
Not to Scale

N



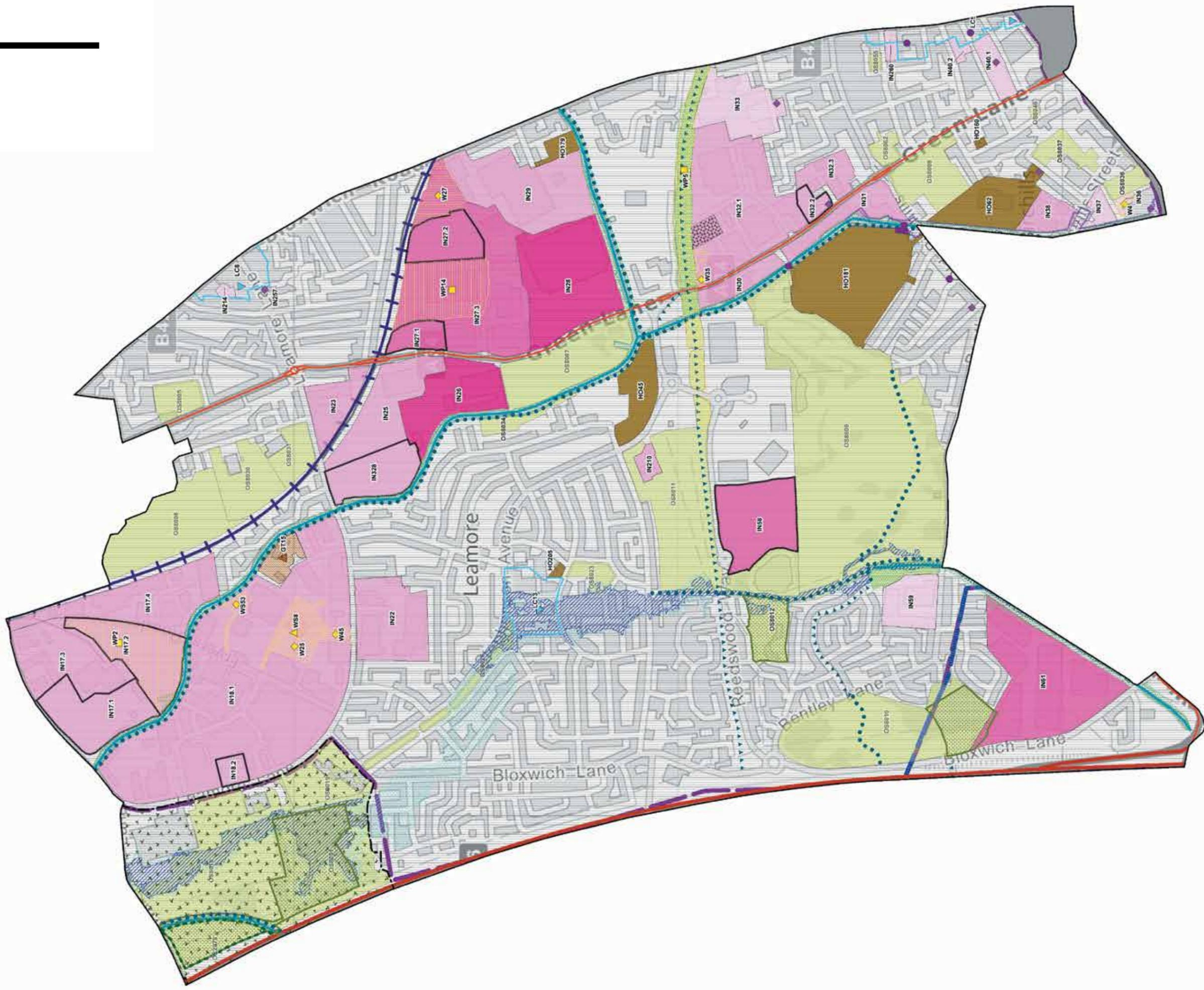
Bentley and Darlaston North

Not to Scale



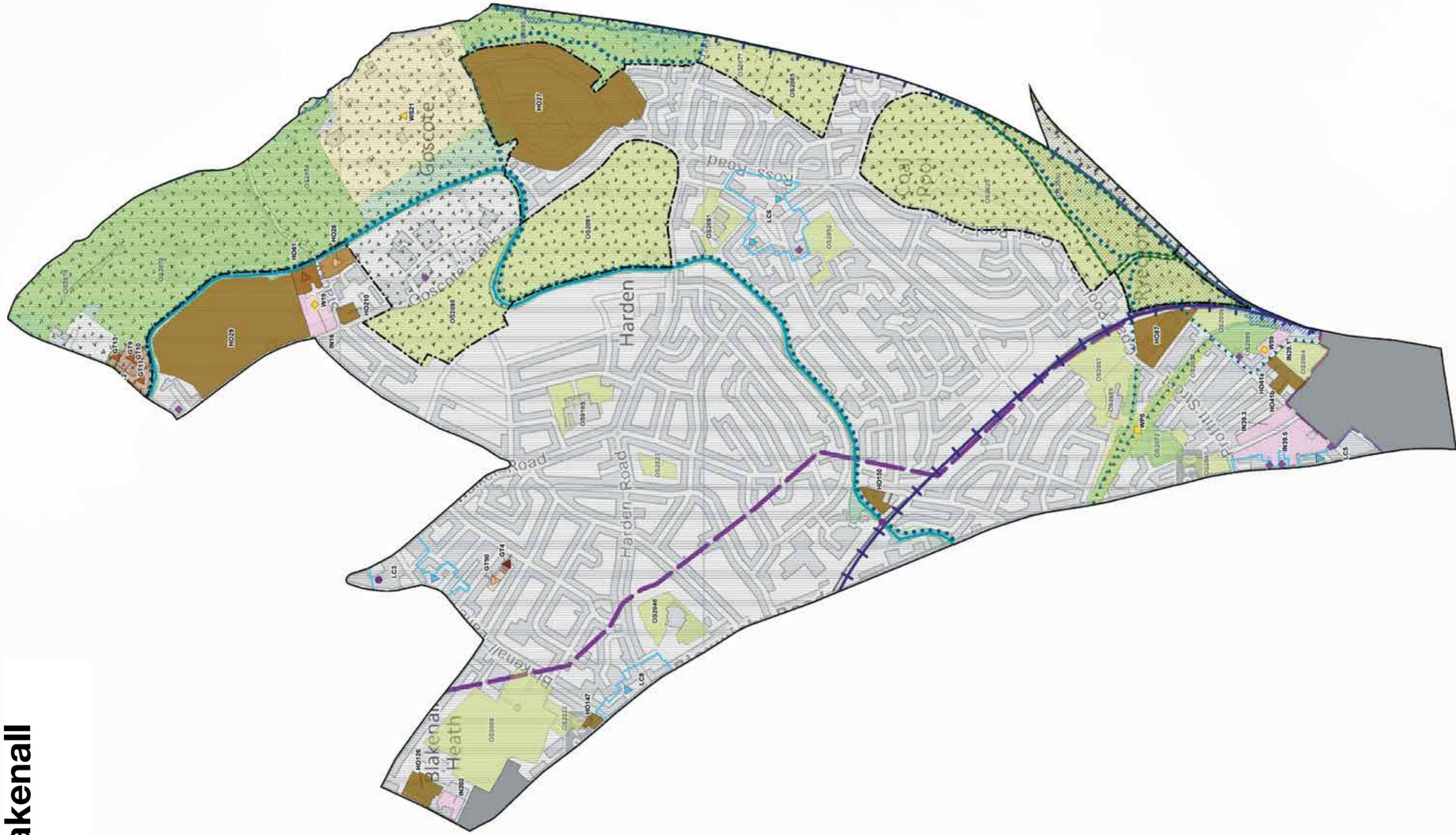
Birchills Leamore

Not to Scale
N



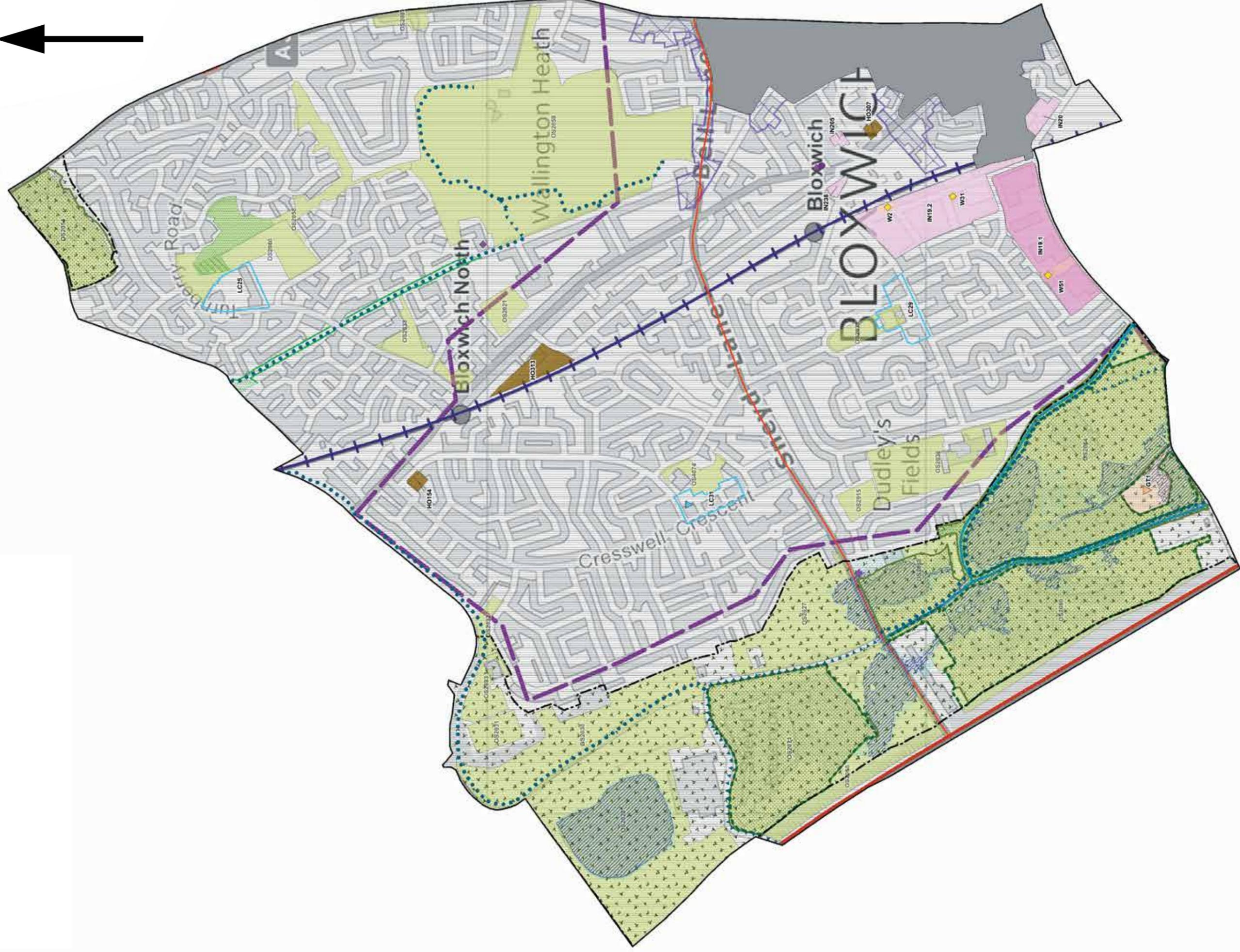
Blakenall

Not to Scale



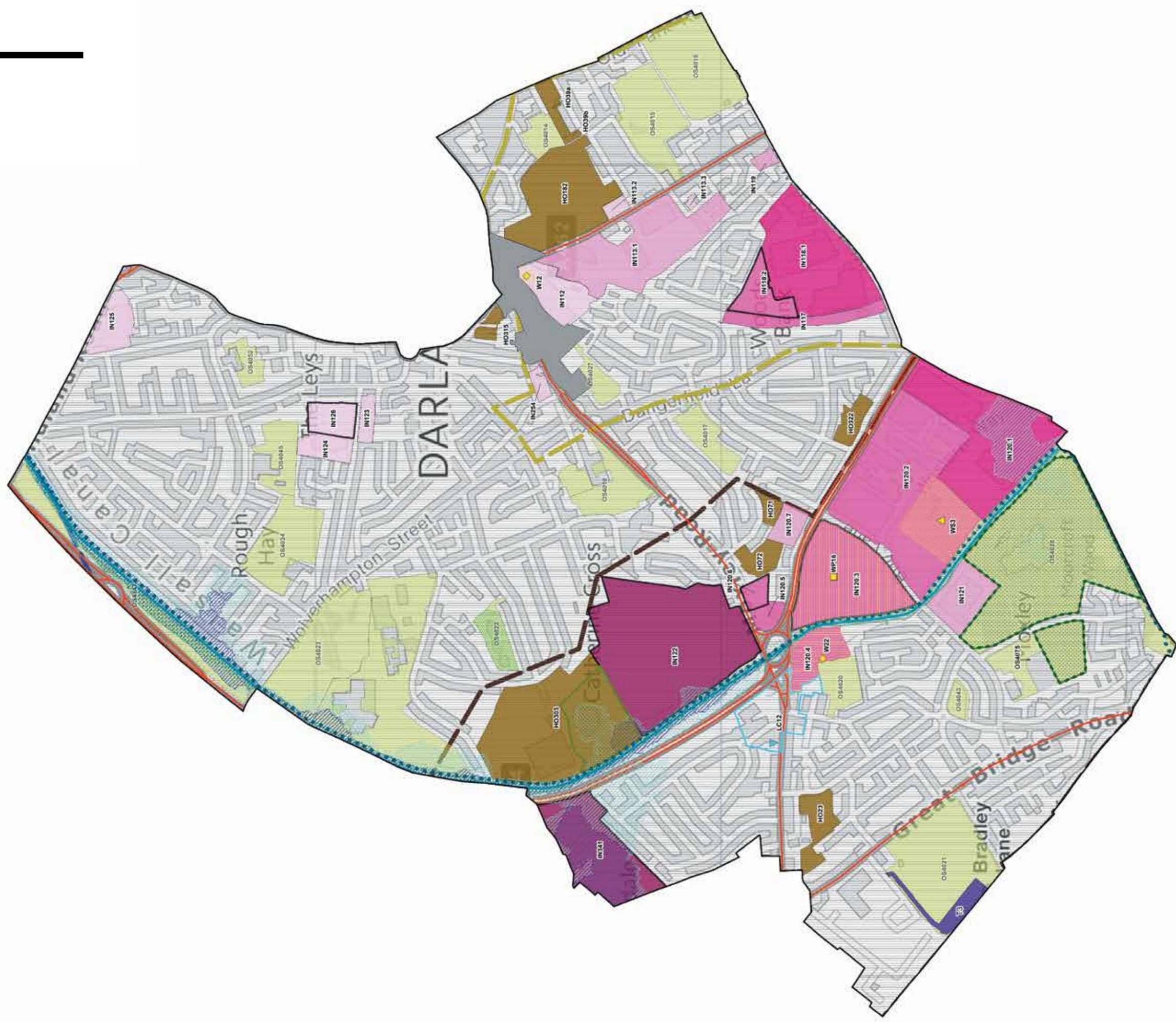
Bloxwich West

Not to Scale
N




Darlaston South

Not to Scale
N



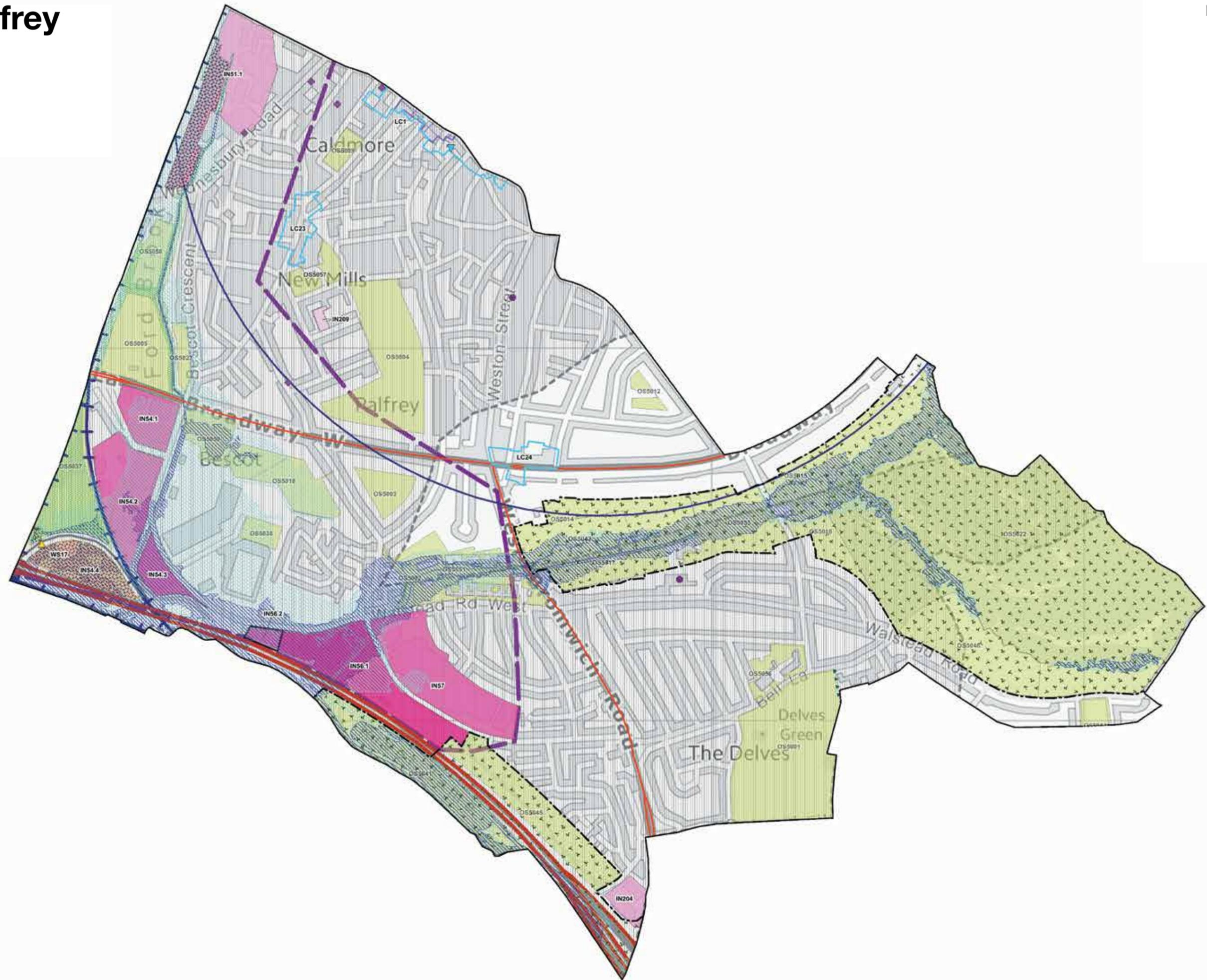
Paddock

Not to Scale



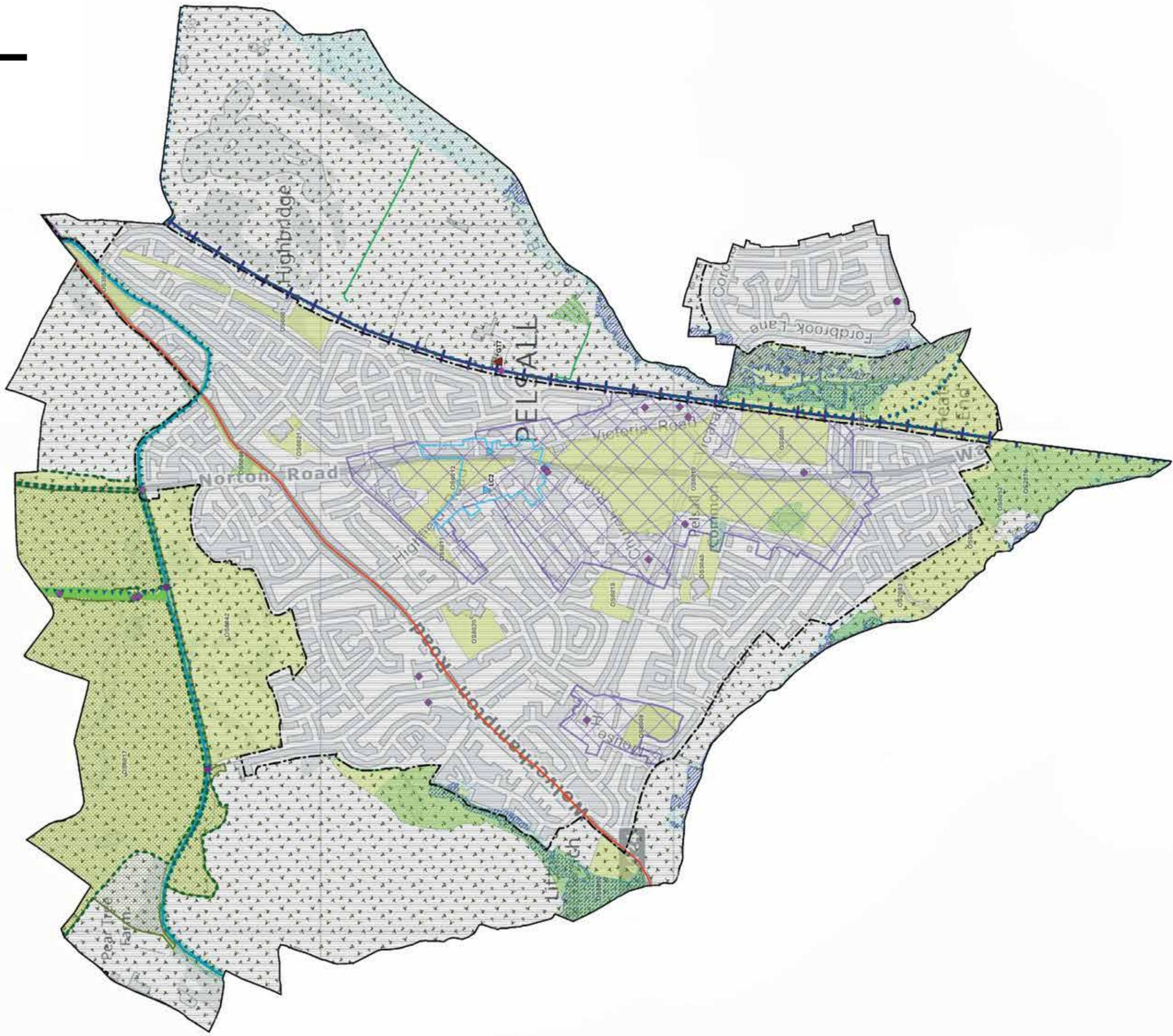

Palfrey

Not to Scale



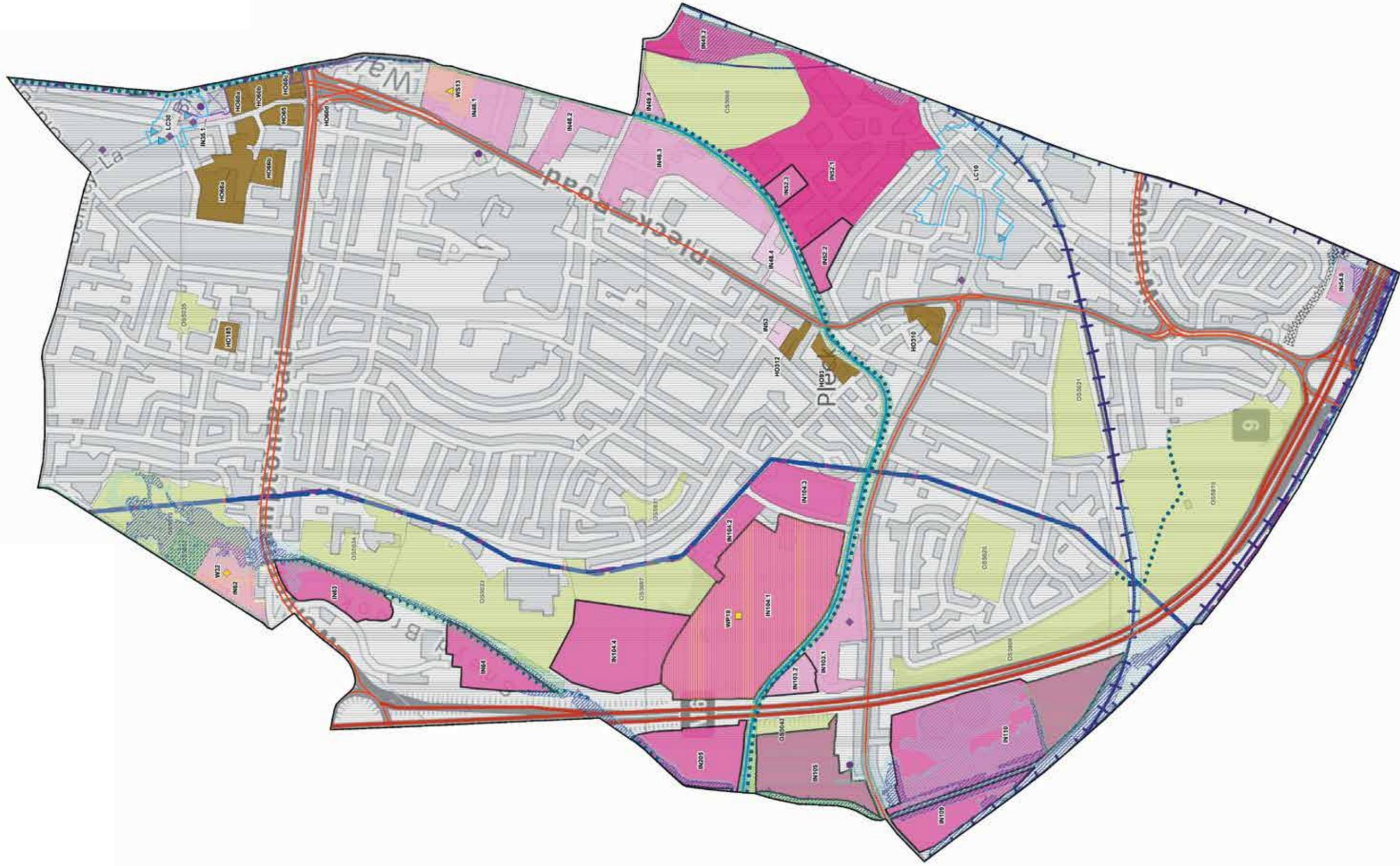
Pelsall

Not to Scale



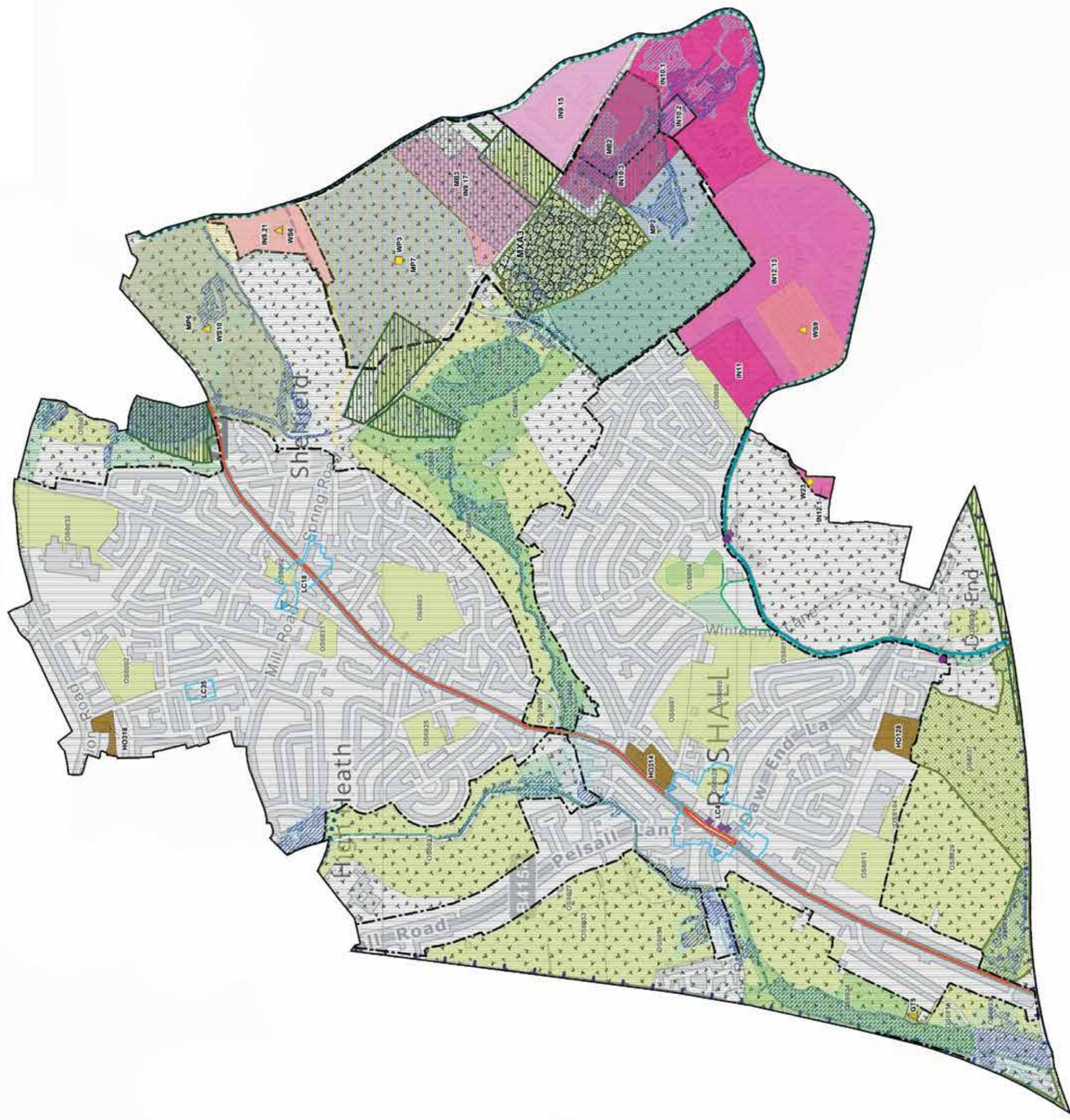

Pleck

Not to Scale



Rushall Sheffield

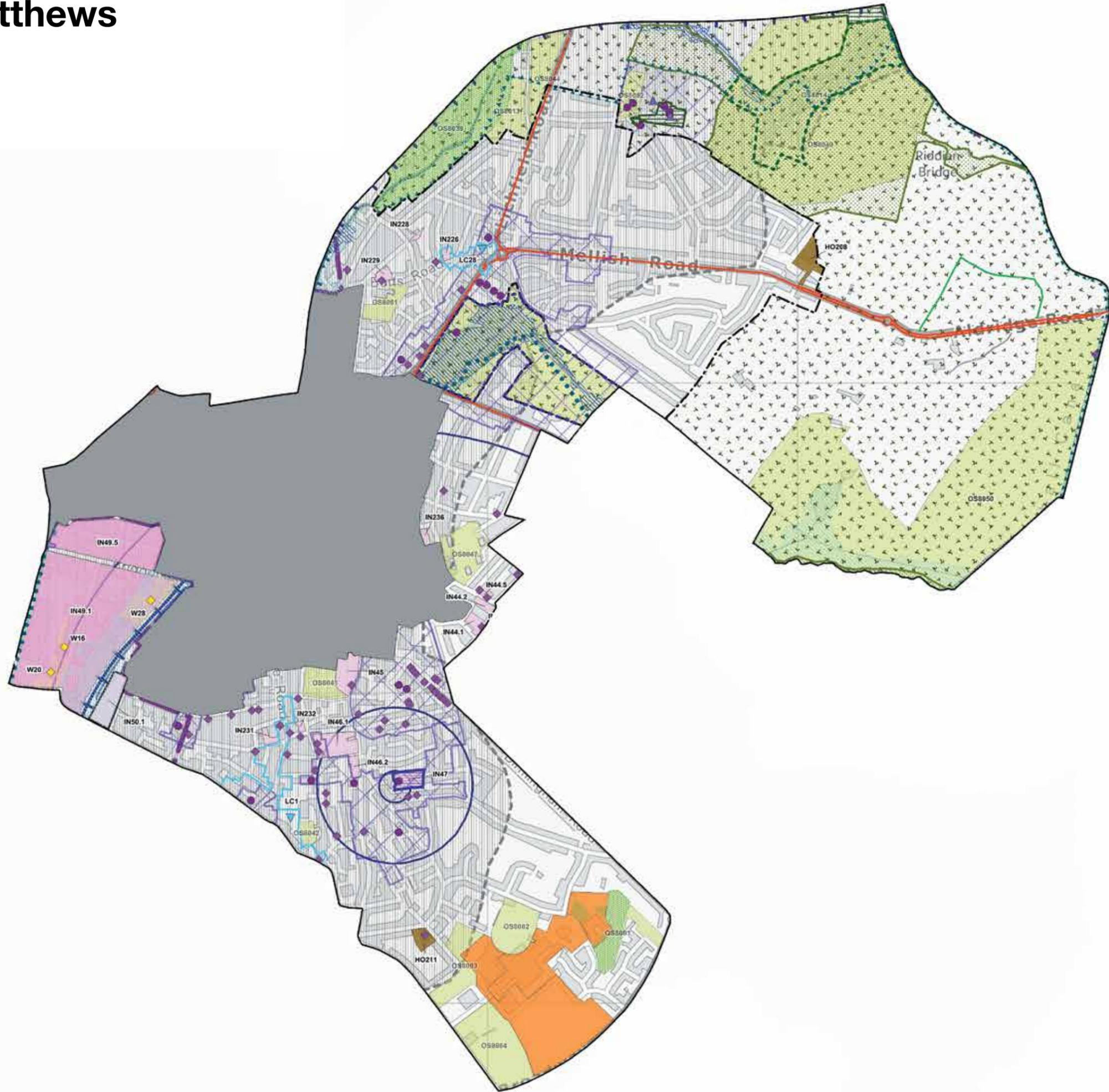
Not to Scale



St Matthews


Not to Scale

N



Streetly

Not to Scale



Willenhall North

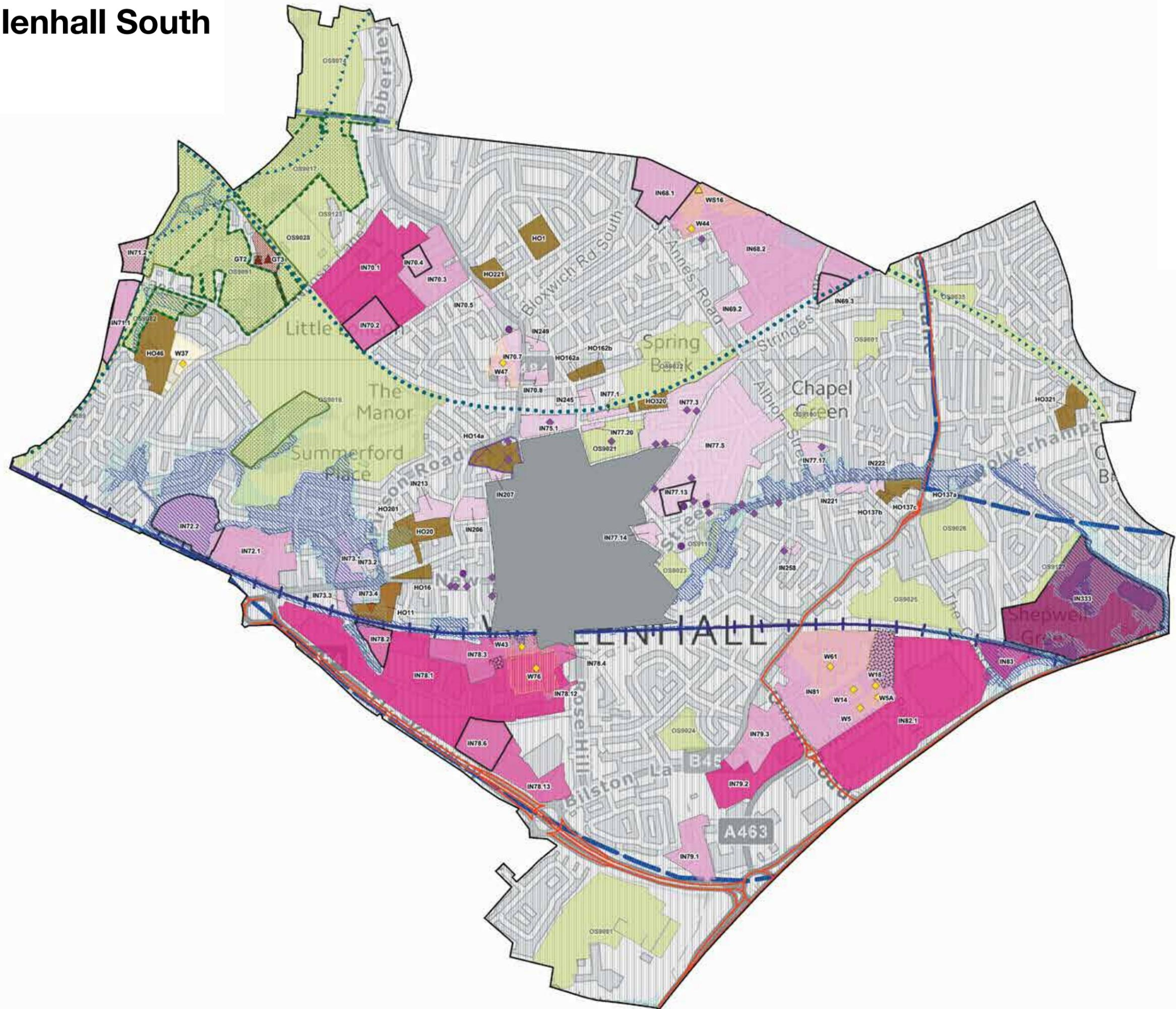
Not to Scale



Willenhall South

Not to Scale

N



Planning Policy Team

Regeneration and Development
Economy and Environment Directorate
Walsall Council
Darwall Street
Walsall
WS1 1DG
Telephone: 01922 658020
Fax: 01922 652670

Email: planningpolicy@walsall.gov.uk
Website: www.walsall.gov.uk/planning_policy